# Regional Transit Connections Plan



#### **AGENDA**

- 1. Introductions
- 2. RTC Program Overview
- 3. Existing Conditions Summary
- 4. Community & Stakeholder Engagement
- 5. Discussion/Feedback
- 6. Questions and Wrap Up



## San Mateo County Transportation Authority (TA)

#### **Overview**

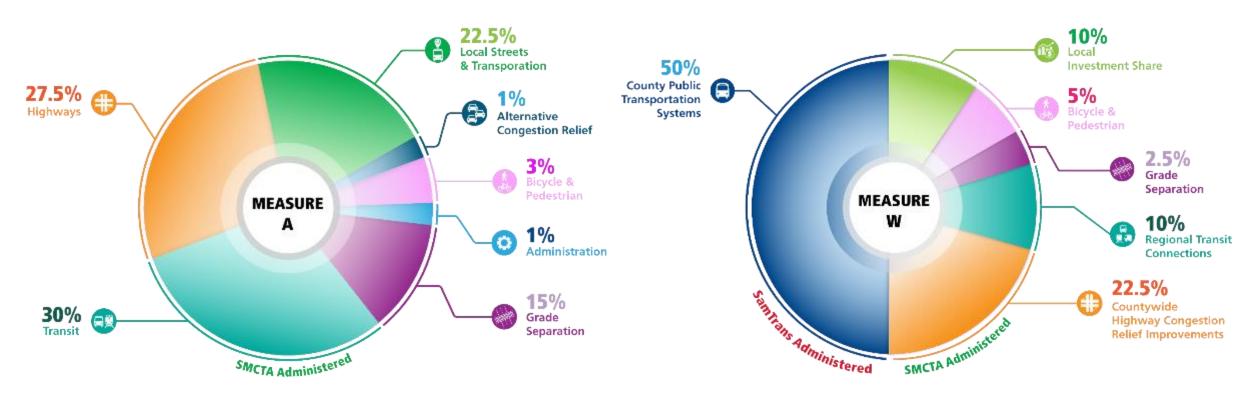
- Created in 1988 through the passage of Measure A
- Oversees administration of voter-approved Measures A & W funding for:



- Advocate and/or apply for Federal, State, and Regional funding
- Sponsor and deliver highway projects of countywide significance
  - Ex. US 101 Express Lanes Project San Mateo County (operational 2023)
- Provide technical assistance to/manage projects for local jurisdictions



#### **Funding Programs**

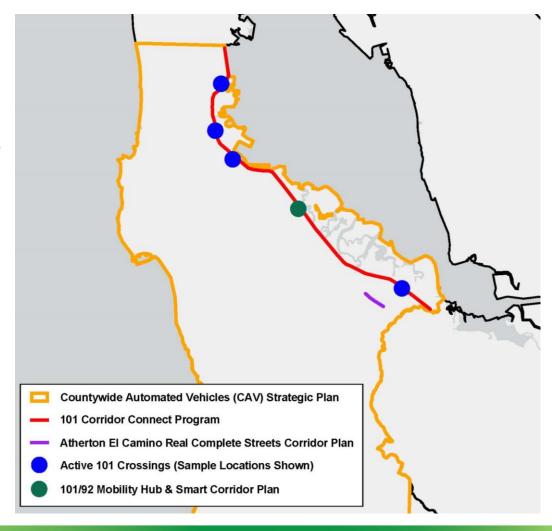


**Measure A** generates approximately **\$100 million** annually. **Measure W** generates approximately **\$50 million** annually for the TA. Half of Measure W funds are administered directly by SamTrans and account for an additional **\$50 million** annually.



### **SMCTA PROJECT HIGHLIGHTS**

- 101 Corridor Connect Program: Advance multimodal options within the county
- 101/92 Mobility Hub & Smart Corridor Plan: Envision a separate bikeway and new transit hub at the interchange
- Countywide Automated Vehicles (CAV)
   Strategic Plan: Identify strategies for AV's within the county
- Active 101 Crossings: Identify pedestrian/bike crossings along Highway 101
- Atherton El Camino Real Complete Streets
   Corridor Plan: Generate complete street
   alternatives for El Camino Real

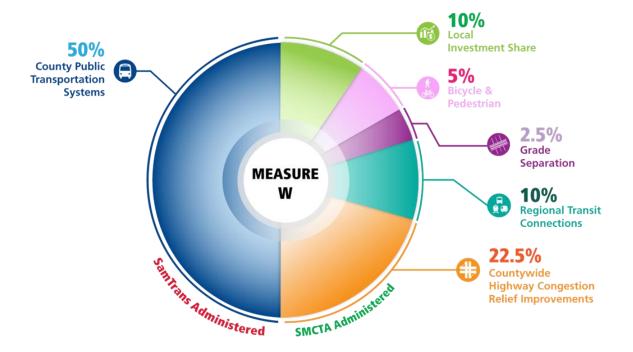




# Regional Transit Connections Plan Overview



# Measure W & RTC



- Measure W Created a new TA Program Category – Regional Transit Connections (RTC)
- 10% of total Measure W revenue goes toward the RTC Category
- TA Strategic Plan (2020-2024) called for RTC Plan & Capital Improvement Program to guide funding decision



# PLAN GOALS



Establish guidelines for a competitive RTC Program to support the preparation and evaluation of grant applications.

02

Provide information to potential RTC Program applicants about current regional travel trends and unmet regional travel needs.

03

Develop a capital improvement plan to assess potential RTC Program funding needs.



# RTC PROGRAM OVERVIEW

- Over 700k trips originating in San Mateo County end in either Alameda, San Francisco or Santa Clara Counties
- Invest in infrastructure and services designed to improve transit connectivity between counties
- Encourage drivers to choose transit and help improve travel to and from San Mateo County, while also helping the county reach its climate goals
- Measure W provides funding for regional transit improvements within the county and between surrounding counties





#### RTC PROGRAM OVERVIEW

 Program will fund regional transit improvements such as rail, ferry or express bus projects

 Operations and capital projects eligible

#### **Examples of Eligible Projects**



Rider Experience and Station Access Improvements



**New Ferry Terminals and Vessels** 



**Enhanced Express Bus Service** 



### RTC PLAN SCHEDULE OVERVIEW

#### **RTC Plan Components**

Existing
Conditions
Analysis & Project
Inventory

**Draft Completed** 

Community & Stakeholder Engagement

Feb – Apr 2024

Capital Improvement Program

**Apr – May 2024** 

Program
Framework and
Plan Development

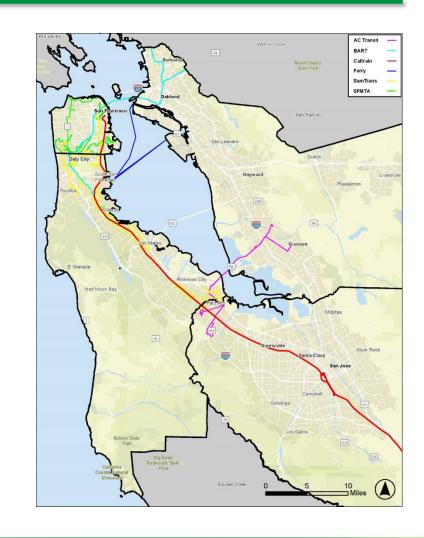
May - Sep 2024



# **Existing Conditions Summary**



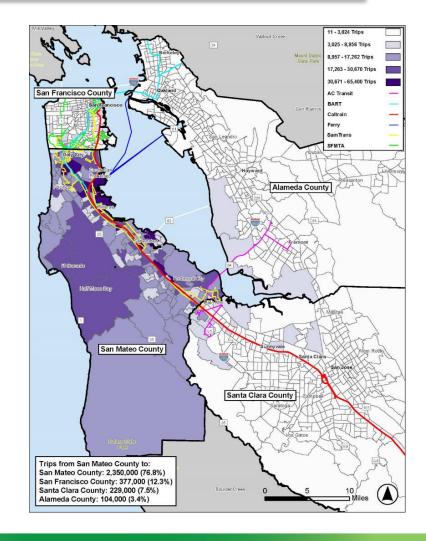
- Project study area includes Alameda County, San Francisco County, San Mateo County, and Santa Clara County
- Existing intercounty transit service provided by:
  - Alameda-Contra Costa Transit District (AC Transit)
  - Bay Area Rapid Transit (BART)
  - Caltrain
  - San Mateo County Transit District (SamTrans)
  - San Francisco Bay Ferry
  - San Francisco Municipal Transportation Agency (SFMTA)





#### **Key Findings for All Trips Originating in San Mateo**

- 3.06 million trips begin in San Mateo County each day
  - 76.8% (2.35 million) end in San Mateo
  - 12.3% (377k) end in San Francisco
  - 7.5% (229k) end in Santa Clara
  - 3.4% (104k) end in Alameda



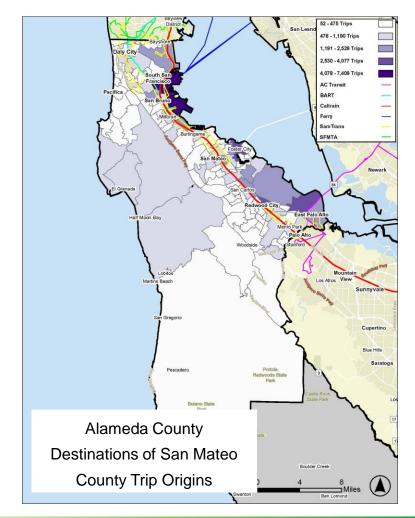


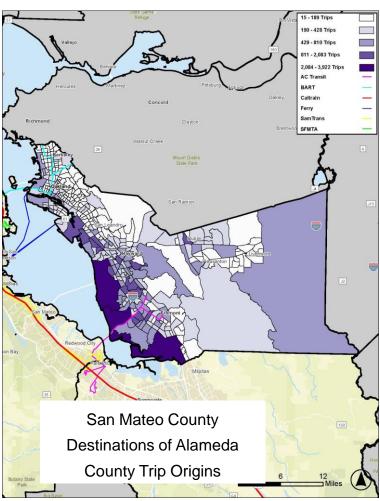
Mode	Year	Alameda	San Francisco	San Mateo	Santa Clara	Average
Public	2019	16.3%	34.3%	10.3%	4.3%	16.3%
	2021	13.0%	27.4%	8.2%	3.3%	13.0%
Transit	Percent	-20.2%	20.104	20 404	27 704	20.2
	Change	-20.270	-20.1%	-20.4%	-23.3%	-20.2
Work from Home	2019	6.5%	6.5%	5.7%	5.3%	6%
	2021	16.3%	17.0%	15.4%	15.5%	16.1%
	Percent Change	+150.8%	+161.5%	+170.2%	+192.5%	+168.3%

- Since COVID-19, entire study area has seen decrease in public transit usage and corresponding increase in residents working from home
- San Mateo County saw second largest decrease in public transit use and increase in residents working from home



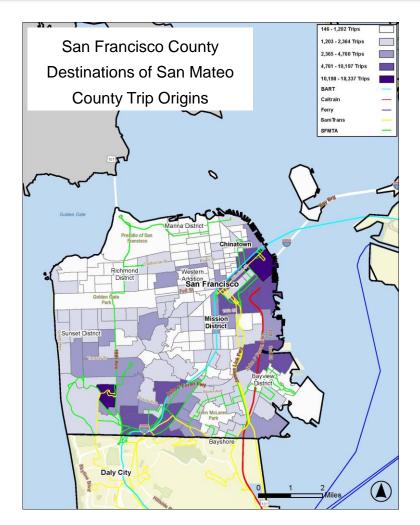
Alameda County to San Mateo County Travel Patterns

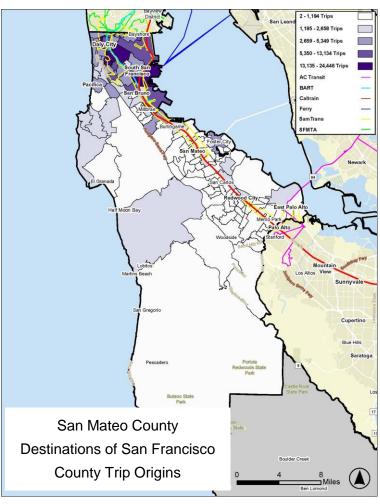






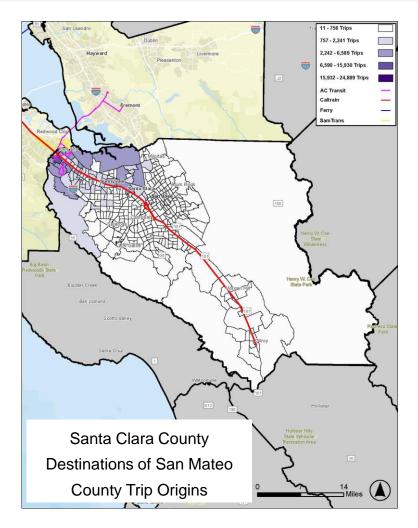
San Francisco County to San Mateo County Travel Patterns

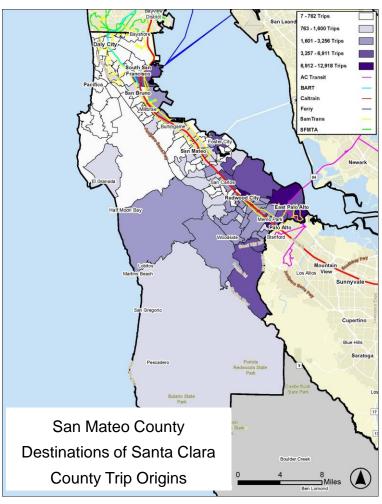






Santa Clara County to San Mateo County Travel Patterns







# Other Travel Modes Supporting the Regional Transit Network Micromobility (Bike and/or Scooter Share):

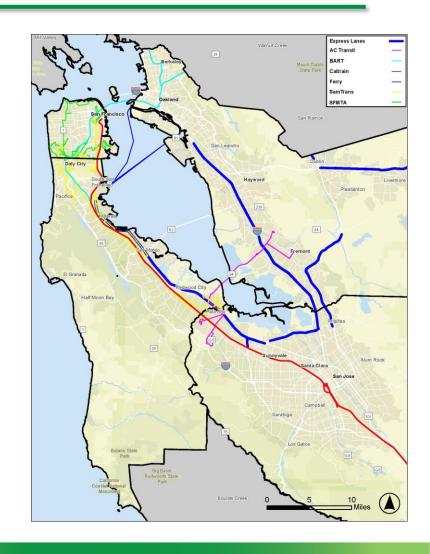
- Bay Wheels stations
- Bicycle lockers operated by BikeLink
- Spin joint bikeshare program with the Cities of Burlingame and Millbrae

#### **Private Employer Shuttles:**

• Apple, Genentech, Meta, Google, Stanford, and others

#### **Express Lane Network**

Along Interstate (I-) 580, I-680, I-880, State Route (SR) 237, US
 101, and SR 85





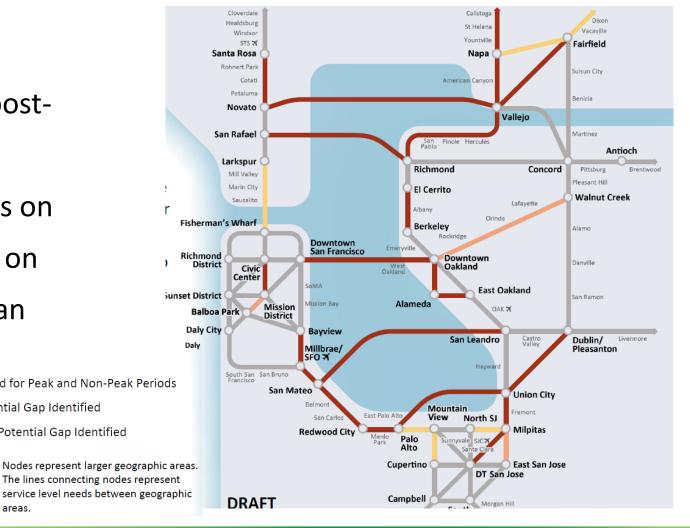
#### MTC TRANSIT 2050+

#### **Regional Needs & Gap Assessment**

- Identified potential service gaps for post-**COVID** transit riders
- Highlighted both north/south services on the Peninsula and east/west services on major bridges between Alameda & San **Potential Gaps Identified: Mateo County**

Potential Gap Identified for Peak and Non-Peak Periods Peak-Period only Potential Gap Identified Non-Peak Period only Potential Gap Identified No Gap Identified Nodes represent larger geographic areas. The lines connecting nodes represent

areas.





#### **COMMUNITY & STAKEHOLDER ENGAGEMENT**



#### **Engagement Activities**

- April 3: Virtual Community Meeting
- Pop-up Events (up to 10)
- Small Group Meetings: Labor facilitated, community organizations, employers
- Online Survey (closes end of April)
- Virtual engagement: social media, project webpage



#### DISCUSSION/FEEDBACK

- What Did We Miss?
- Existing Conditions/Travel Trends Not Included?
- Which county would you like to be prioritized for improving travel connections with San Mateo County?
- How can regional transit connections be improved in San Mateo County?
  - More direct routes and fewer transfers
  - Shorter wait times
  - Transit speed and reliability improvements
  - Better links between transit, bikeshare, and other mobility options
  - More rider education initiatives
  - Other?



### **THANK YOU!**



#### **Project Contacts**

Patrick Gilster
Director, Planning and Fund Management
gilsterp@samtrans.com

Amy Linehan
Government and Community Affairs Officer
<a href="mailto:linehana@samtrans.com">linehana@samtrans.com</a>

